





HALYAL ANALYSIS REPORT

Comment by Admin

There is no comment posted by admin.

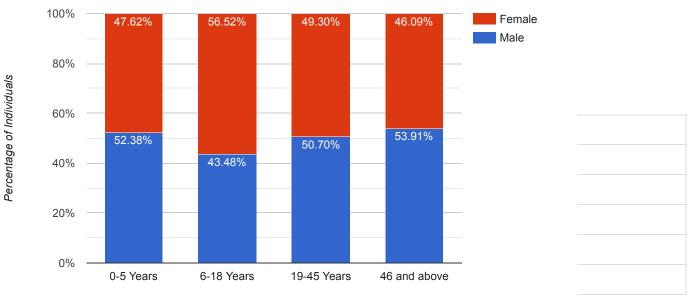
1. Demographic Profile

Total Household	80
Total Population	418
Gender Ratio	981 Females per 1000 Males
Average Members per Family	5

1.1 Gender Wise Population Across Age Groups

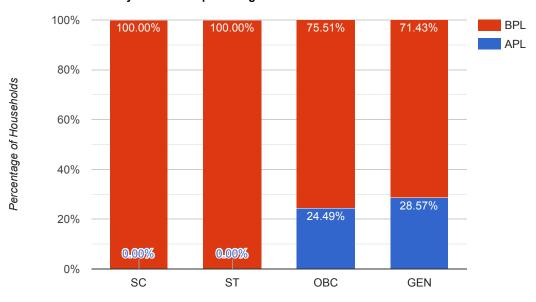
Age	0-5 Years	6-18 Years	19-45 Years	46 and Above	Total
Male	11	30	108	62	211
Female	10	39	105	53	207





Ann Cround

Poverty Line across prevailing caste sections

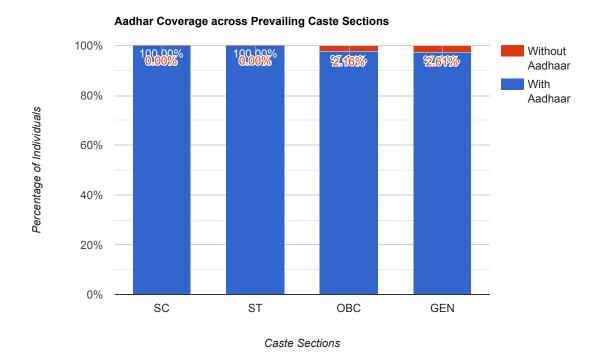


Caste Sections

1.3 Aadhaar Coverage Across Prevailing Caste Section

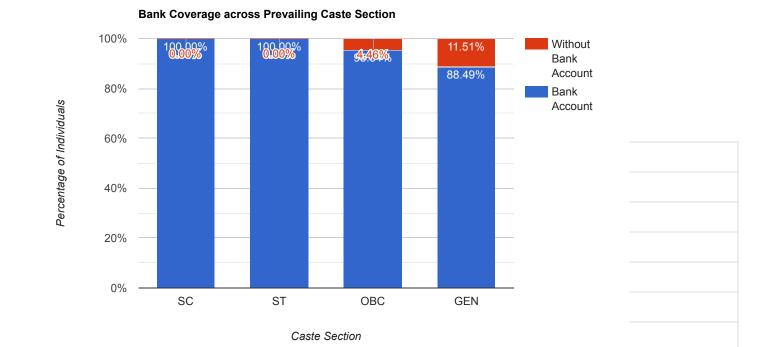
Caste Section	With Aadhar	Without Aadhar	Total
sc	30	0	30
ST	4	0	4
OBC	226	5	231
GEN	149	4	153

Total	409	9	418

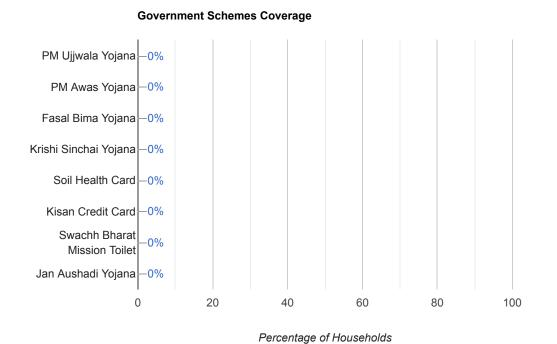


1.4 Bank Coverage Across Prevailing Caste Section

Caste Section	With Bank Account	Without Bank Account	Total
sc	30	0	30
ST	4	0	4
OBC	193	9	202
GEN	123	16	139
Total	350	25	375



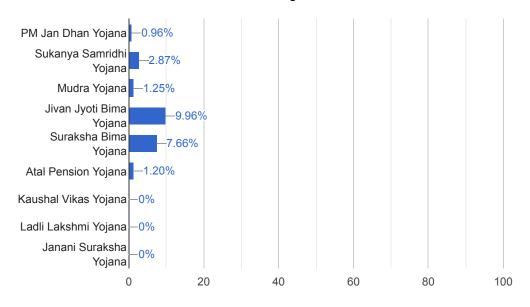
<i>I</i>	SOII неакп Сага	U
8	Kisan Credit Card	0



S. No.	Name	Benificiary Individuals
1	PM Jan Dhan Yojana	4

2	Sukanya Samridhi Yojana	12
3	Mudra Yojana	1
4	Jivan Jyoti Bima Yojana	23
5	Suraksha Bima Yojana	32
6	Atal Pension Yojana	5
7	Kaushal Vikas Yojana	0
8	Ladli Lakshmi Yojana	0
9	Janani Suraksha Yojana	0

Government Schemes Coverage



Percentage of Individuals

1.6 Migration Scenario

Category	Total population in village	Total number of migrants to city
sc	30	0
ST	4	0
OBC	231	0
GEN	153	0
Total	418	0

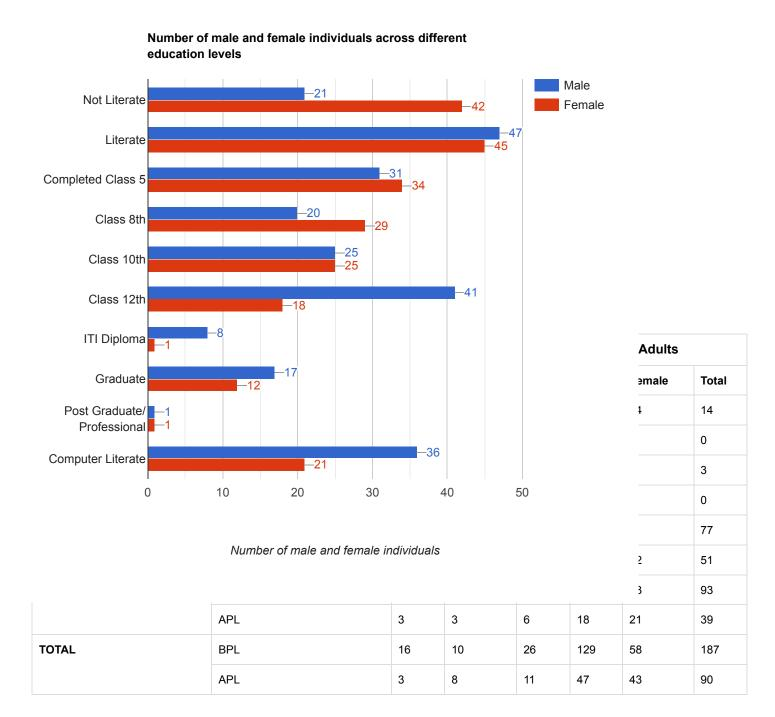
Migration Percentage across Caste Sections

Perticulars	Village Data
Literacy Rate male	90.05
Literacy rate female	79.71
Total Literacy rate	84.93
Total Number of primary Schools Govt. or Distance (Km) if located outside village	1
Total Number of primary Schools Private or Distance (Km) if located outside village	0 km
Total Number of middle Schools Govt. or Distance (Km) if located outside village	1
Total Number of middle Schools Private or Distance (Km) if located outside village	0 km
Total number of secondary Schools Govt. or Distance (Km) if located outside village	1
Total number of secondary Schools Private or Distance (Km) if located outside village	0 km
Total number of ITI/Diploma institutes or Distance (Km) if located outside village: Govt	0 km
Total number of ITI/Diploma institutes or Distance (Km) if located outside village: Private	0 km
Total number of colleges or Distance(Km) if located outside village: Govt.	0 km

Total number of colleges or Distance(Km) if located outside village: Private	0 km
Anganwadi availability	yes
Percentage of male students enrolled in schools	59.38
Percentage of female students enrolled in schools	67.50
Number of primary schools per thousand population	1
Average distance to nearest school (km)	0
Ratio of boys to girls having school education	25:32
Ratio of boys to girls having college education	26:12

2.2 Number of male and female individuals across different education levels

Education Level	Male	Female
Not Literate	21	42
Literate	47	45
Completed Class 5th	31	34
Class 8th	20	29
Class 10th	25	25
Class 12th	41	18
ITI Diploma	8	1
Graduate	17	12
Post Graduate/Professional	1	1
Computer Literate	36	21



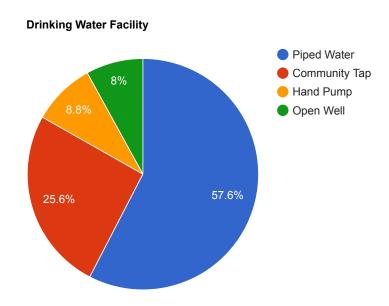
2.4 Health

Particulars	Village Data
Primary Health centres	1
Number of primary health centres per thousand population	2.39
Civil Hospital	no

Major Health Problem	Yes Diabitis, Yes Calf, Yes Diabities,

2.5 Drinkage Water Facility

Availability of Drinking Water	Village Data
Piped Water	72
Community Tap	32
Hand Pump	11
Open Well	10
Other Resource	

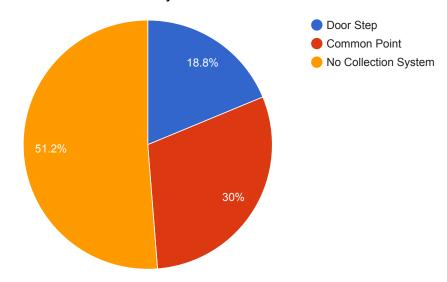


2.6. Drainage Facility and Sanitation

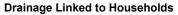
2.6.1. Household Waste Collection System

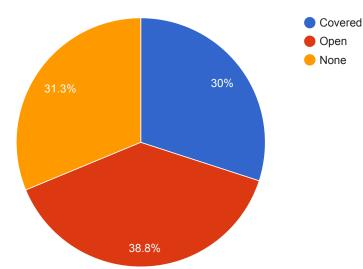
Household Waste Collection System	Village Data
Door Step	15
Common Point	24
No Collection System	41





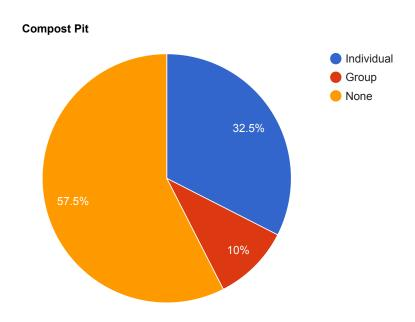
Covered	24
Open	31
None	25





2.6.3. Compost Pit

Compost Pit	Village Data
Individual	26
Group	8
None	46

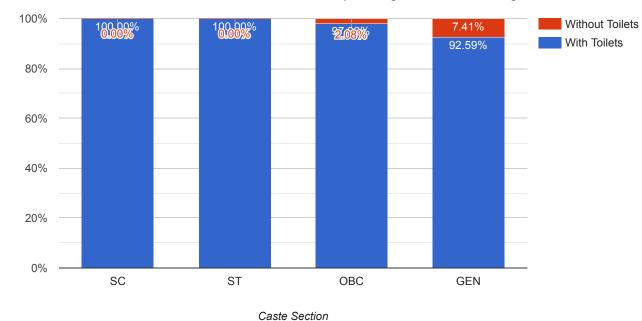


2.6.4. Households with and without toilets across different prevailing caste section in village

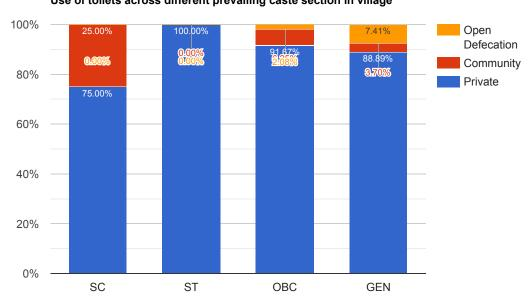
Caste Section	With Toilet	Without Toilet	Total
SC	4	0	4
ST	1	0	1
OBC	47	1	48
GEN	25	2	27

Percentage of Households





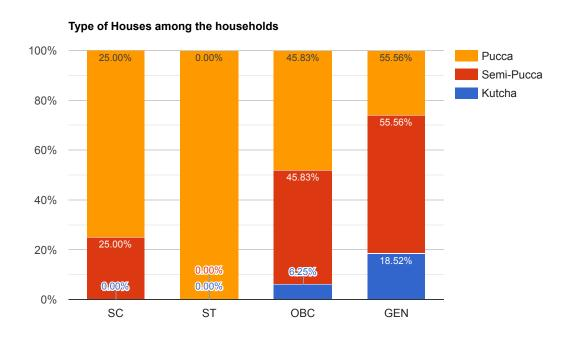
Use of toilets across different prevailing caste section in village



2.7. Type of Houses among the households

Caste Section	Kutcha	Semi-Pucca	Pucca	Homeless
SC	0	1	3	0
ST	0	0	1	0

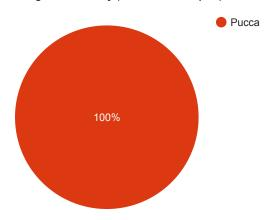
OBC	3	22	23	0	
GEN	5	15	7	0	



2.8. Village Connectivity (Road and Transport)

Distance of the Village from the nearest Highway/Major Dist. Road (in km)	4		
Is the village connected to the above by a pacca road?	yes		
If yes, details of the Approach Road/Connecting Ro	pad		
i) Length of the Road (in km)	4	ii) Year of construction	2014
iii) Scheme under which constructed	PMGSY	iv) Present Status (complete/incomplete)	Complete
Length of internal roads (inside village/hamlets)	0	2	2
What is the mode of transport available?			
Frequency of the available mode of transport		Frequent	

Village Connectivity (Road and Transport)



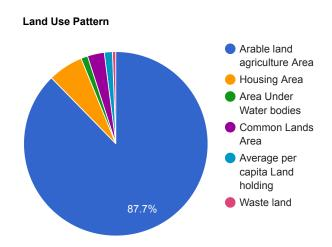
Village Infrastructure / Basics Amenities / Services	Located in Village (Yes/No)	Nos.	Distance KM, If located outside
Banks/ ATM	yes	1	0
SHG's	yes	50	0
NGOs	no	0	0
Post Office	yes	0	0
Gas agencies	yes	1	0
Electricity Office	no	0	0
Petrol Pumps in village	no	0	0
KisanSewa Kendra	no	0	0
KrishiMandi	no	0	0
Fare Price Shop	yes	1	0
Milk Cooperative/Collection Centre	yes	1	0
Railway Station	no	0	0
Bus Stop	yes	3	0
Veterinary Care Centre	yes	1	0
Sports Facility/Grounds	no	0	0
Number of common sanitation complexes	no	0	0

3. LAND AND AGRICULTURE RESOURCES

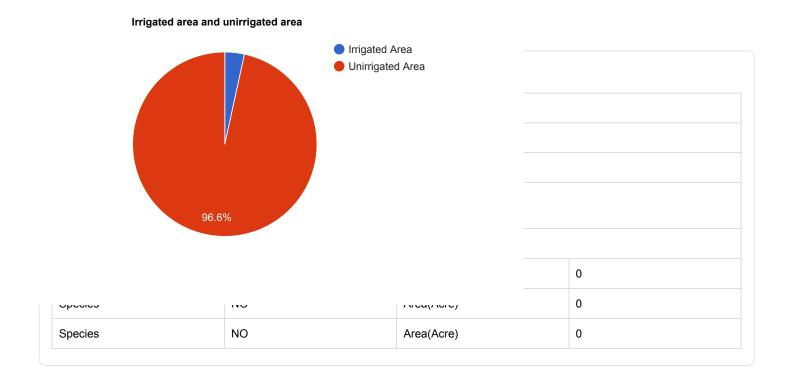
3.1. Land Use Pattern

3.1. Land Use Pattern

Arable land agriculture Area(Acres)	740
Forest Area (Acre)	0
Housing/Abadi Area(Acres)	52
Area Under Water bodies(Acres)	10
Common Lands Area(Acres)	25
Average per capita Land holding (Acre)	12
Waste land(Acres)	5.5



Irrigated area and unirrigated area of total cultivable area



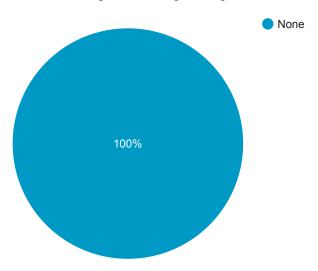
Forest & Horticultural Profile

3.3. Source Wise Irrigation Coverage among then households

Particulars	Village Data
Canal	0
Tank	0
River	0
Borewell	0
Others	0

None	56
110110	00

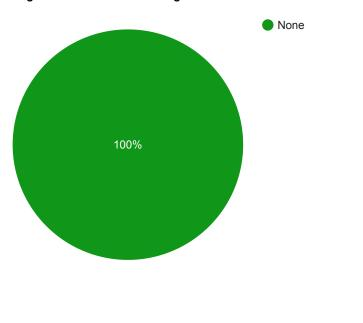




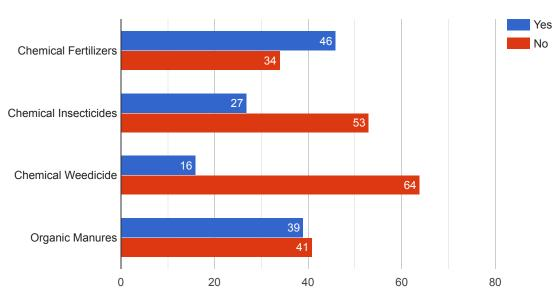
3.4. Irrigation methods used among the households

Particulars	Village Data
Drip	0
Sprinkler	0
Flooding	0
None	56

Irrigation methods used among the households



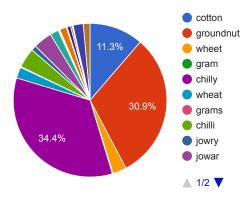
Use of Chemicals and Fertilizers



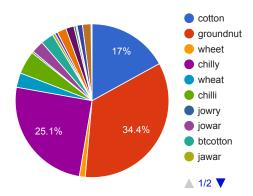
3.6. Agricultural Produce

3.6.1. Percentage cropped area of major crops

Percentage cropped area of major crops



Average Productivity per acre(in quintals) of major crops

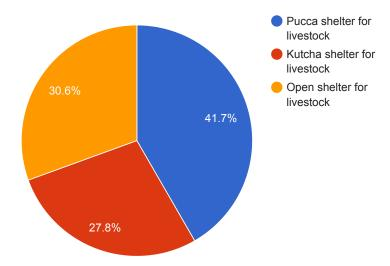


4. LIVESTOCK ASSETS

4.1. Cattle population, productivity, shelter and waste

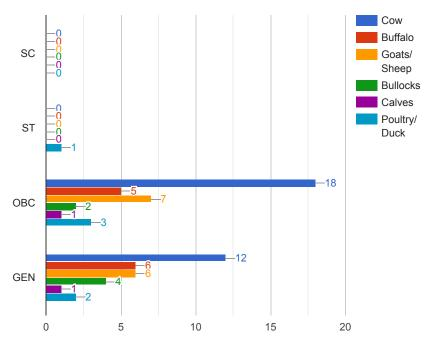
Particulars	Village Data
Total No. of Livestock	69
Pucca shelter for livestock	15
Kutcha shelter for livestock	10
Open shelter for livestock	11
Average daily production of milk(Litres)	113
Total animal waste/cow dung(Kg) per day	357

Cattle population, productivity, shelter and waste



						0
						1
OBC	18	5	7	2	1	3
GEN	12	6	6	4	1	2

Cattle wise population per household among various



Cattle wise population per household

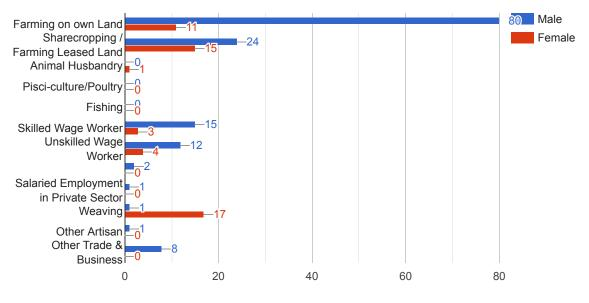
Poultry/Duck

5. LIVELIHOOD ECONOMICS

5.1. Occupation Pattern

Caste Section	CowBuffalo	
	Male	Female
Farming on own Land	80	11
Sharecropping /Farming Leased Land	24	15
Animal Husbandry	0	1
Pisci-culture/Poultry	0	0
Fishing	0	0
Skilled Wage Worker	15	3
Unskilled Wage Worker	12	4
Salaried Employment in Government	2	0
Salaried Employment in Private Sector	1	0
Weaving	1	17
Other Artisan	1	0
Other Trade & Business	8	0

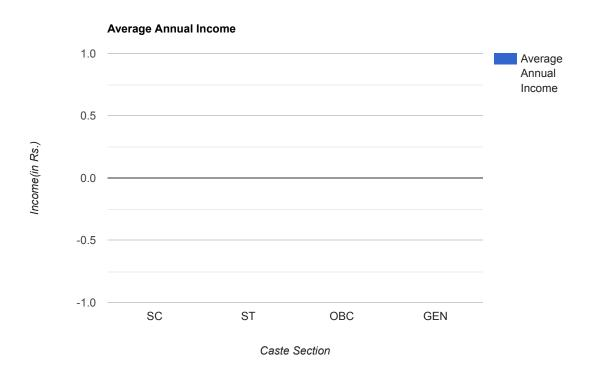
Occupation Pattern



Number of Individuals

5.2. Average annual income per family across prevailing caste category

Caste Section	Average Annual Income	
SC	0	
ST	0	
OBC	0	
GEN	0	

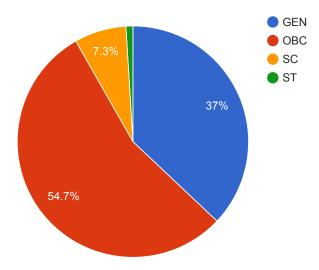


6. SOURCE OF ENERGY AND POWER

6.1.1. General Information

Caste Section	Registered Electricity Connection to Households	
sc	30	
ST	4	
ОВС	226	
GEN	153	
Total	413	

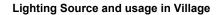
Lighting Source and usage in Village

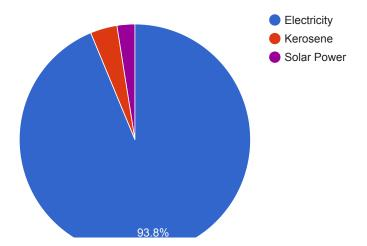



Total Electric Load of common village facilities: 9.29(kW)

6.1.3. Lighting Source and usage in Village

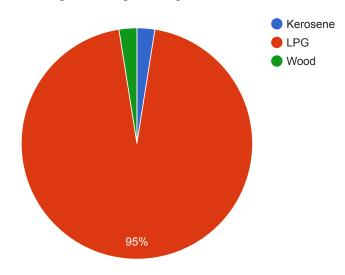
Lighting Source	Households (nos.)
Electricity	75
Kerosene	3
Solar_Power	0
Other	0
Solar Power	2







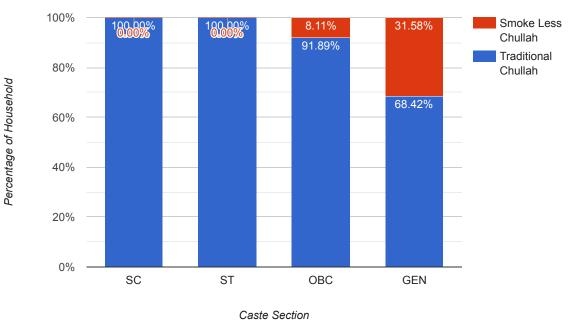
Cooking Fuels Usage in Village



6.1.5. Cooking Chullah Usage in village

Caste Section	Traditional Chullah	Smoke Less Chullah
SC	4	0
ST	1	0
OBC	34	3
GEN	13	6

Cooking Chullah Usage in village



Copyright & Ohnat Bharat Abhilyan 2017 All rights reserved.